

KANSAS GEOLOGICAL SOCIETY



Volume 83 Number 6

November—December 2008

IN THIS ISSUE

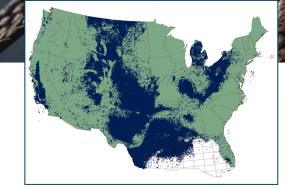
Member Profile: Bill Johnson

Meet The Candidates Page 14

Book Review – Prudhoe Bay







Geological Products

Lasso up all the digital LAS well log data you need from the industry's largest collection

With LASSO, lock in TGS' program rates on digital LAS well data from our US collection, growing at an unprecedented pace to more than 500,000 wells over the next several months. LASSO strengthens your exploration projects with the higher-order capabilities of increased digital well log use. LASSO digital data from TGS, the industry's well log data leader, is quality controlled and available online for immediate downloads.

For more information about LASSO, contact your TGS account representative or call 1- (888) LOG-LINE.



Geophysical Products

© TGS-NOPEC Geophysical Company. All rights reserved.

www.tgsnopec.com

NORWAY +47 66 76 99 00 | USA +1 713 860 2100 | UK +44 (0) 1234 272122 | AUSTRALIA +61 8 9480 0000

Table of Contents

Features:

Member Profiles:		
Bill Johnson		0
Meet The Candidates	1	4

Book Review

Discovery at Prudhoe Bay: Mountain Men and Seismic Vision Drilled Black Gold Review by James Barkdull......12

Departments & Columns:

President's Letter	.7
From the Manager	. 9
Professional Directory	.19
Advertiser's Directory	17
KGS Tech Talks	4
Kansas Geological Foundation	23
Exploration Highlights	21
KGF Memorials	26

ON THE COVER:

Be sure to exercise your right to vote for your Kansas Geological Society Board of Directors

CALL FOR PAPERS

The Kansas Geological Society Bulletin, which is published bimonthly both in hard-copy and electronic format, seeks short papers dealing with any aspect of Kansas geology, including petroleum geology, studies of producing oil or gas fields, and outcrop or conceptual studies. Maximum printed length of papers is 5 pages as they appear in the Bulletin, including text, references, figures and/or tables, and figure/table captions. Inquiries regarding manuscripts should be sent to Technical Editor Dr. Sal Mazzullo at <u>salvatore.mazzullo@wichita.edu</u>, whose mailing address is Department of Geology, Wichita State University, Wichita, Kansas 67260. Specific guidelines for manuscript submission appear in each issue of the Bulletin, which can also be accessed on-line at the Kansas Geological Society web site at http://www.kgslibrary.com

SOCIETY Technical Meetings

FALL 2008

Nov. 10—Saibal Bhattacharya—"A Low-Cost, Low BTU Upgradation Plant—An Update"

Nov. 18—Dr. Neil Suneson—"Sequence Stratigraphy, Depositional Environment, and Reservoir Character of the Booch Sandstones (Desmoninesian McAlester Formation), Arkoma Basin, Oklahoma"

Nov. 25—Brian Cardott—"Woodford Shale Gas Play"

Dec. 2— TBA

Dec. 16- Robert White, Whitestar Energy

Dec. 30—TBA

Note: December 16th—the KGS Annual Business meeting will be held immediately following the Technical Meeting

Location for Technical Meetings

All KGS technical presentations are held at 12:30 p.m. at the **Wichita Bar Association**, located at **225 N. Market**, ground floor conference room, unless otherwise noted.

Note: For those geologists who need 30 points to renew their licenses, there will be a sign-in sheet at each presentation and also a certificate of attendance.



KANSAS GEOLOGICAL SOCIETY



BOARD OF DIRECTORS

PRESIDENT Ernie Morrison

PRESIDENT-ELECT Lynn Watney

SECRETARY Beth Isern

DIRECTORS Robert Stolzle Phil Knighton Steve Frankamp TREASURER **Rick Saenger**

ADVISORS Chuck Brewer Kent Crisler

COMMITTEE CHAIRMEN

Advertising Advisory

Annual Banquet Bulletin **Continuing Education** Distinguished Awards Directory Environmental Field Trip Fishing Tournament Future Plans Golf Historian Investment Library

Membership Nomenclature Picnic Public Relations Shooting Tournament Technical Program Ticket Sales

Kent Scribner Chuck Brewer Kent Crisler Doug Davis Sal Mazzullo Robert Cowderv Philip Knighton Larry Richardson Kent Matson Larry Skelton Randy Teter

David Barker Larry Skelton Rick Saenger Roger Martin Ted Jochems Larry Friend John H. Morrison, III Marjorie Crane Robert Cowdery Larry Richardson Robert Cowdery Bill Shepherd

A.A.P.G. DELEGATES

Ernie Morrison Robert Cowdery 2010

2009

Alan DeGood 2009

BULLETIN STAFF

EDITOR Sal Mazzullo salvatore.mazzullo@wichita	a.edu (316) 978-7211
ADVERTISING	
Kent Scribner	
Stelbar Oil Corp.	(316) 264-8378
PROFILES/MEMORIALS Robert D. Cowdery Consultant	(316) 267-9030
EXPLORATION HIGHLIGI	HTS
John H. Morrison, III	
Independent O&G	(316) 263-8281
STATE SURVEY Rex Buchanan KS Geological Survey	(785) 864-3965
SOCIETY NEWS	
KGS Library	(316) 265-8676
EDITOR EMERITUS Wes Hansen	(316) 863-7313

K.G.S. LIBRARY

PHONE 316-265-8676 FAX 316-265-1013 email: frontdesk@kgslibrary.com or Web: www.kgslibrary.com

LIBRARY MANAGER

Rebecca Radford 265-8676 manager@kgslibrary.com

The KGS Bulletin is published bi-monthly by the Kansas Geological Society, with offices at 212 North Market, Wichita, Kansas 67202 Copyright 2006, The Kansas Geological Society. The purpose of the *Bulletin* is to keep members informed of the activities of the Society and to encourage the exchange and dissemination of technical information related to the Geological profession. Subscription to the Bulletin is by membership in the Kansas Geological Society. Limited permission is hereby given by the KGS to photocopy any material appearing in the KGS BULLETIN for the non-commercial purpose of scientific or educational advancement. The KGS, a scientific society, neither adopts nor supports positions of advocacy, we provide this and other forums for the presentation of diverse opinions and positions. Opinions presented in these publications do not reflect official positions of the Society.



mmmm

Eleven Trucks Serving Kansas - Colorado - Texas Nebraska - Illinois

Slickline services using the same Alpine Electronic Pressure Guages as used on DST's

Back pressure testing (G1 & G2)

DST's

1-800-728-5369

FAX: 1-785-625-5620 trilobite @eaglecom.net

SHOPS LOCATED IN:

Hays, KS Scott City, KS

Pratt, KS

Hugoton, KS

Clay City, IL

CAN YOU NAME THE CRITTER?

Sponsored by Trilobite Testing, Inc.


Is your paleo up to date?

If you know the name of the trilobite, submit your guess via e-mail to manager@kgslibrary.com

Remember that Trilobite Testing is sponsoring your efforts, so be sure to thank Paul Simpson the next time that you see him.

Frank Mize guessed the last two! Come on you guys, give Frank some competition!!

Bulletin committee members and PhD's in Paleontology are prohibited from entering.



Call for Papers & Posters AAPG MID-CONTINENT SECTION MEETING TULSA MARRIOTT SOUTHERN HILLS OCTOBER 11-13, 2009

www.2009aapgmidcon.com

Now in the 21st Century both we and future generations must develop every available energy resource at our disposal. The AAPG is welcoming an entirely new generation of geoscientists into our ranks and it is our responsibility as a professional organization to provide the intellectual resources to these new hires (and old hands alike) so that they can develop the new energy resources for generations yet to come.

Abstracts may be submitted for either oral or poster presentations on any of the following topics, in keeping with the Meeting's theme, 'Resources for the Generations':

The Woodford Formation.

Applications for 3-D Seismic: Structure Stratigraphy & Fracture ID.

Reservoir Stimulation: Design, Costs & Results. Horizontal Plays in the Mid-Continent: Geologic

Opportunities, Drilling & Completion Techniques. Fractures & Micro-fractures: Importance to Resource Plays.

Professional Development for Geoscientists: New Hires to Old Hands, Concepts to Completions.

New Oil & Gas Ventures: Buy, Drill & Sell

Mid-Continent Petroleum Systems.

Unconventional Technology in Mature Fields.

Shale & Coalbed Reservoirs in the Mid-Continent. Submit ONLINE for poster, oral or either at: 2009aapgmidcon.com



Deadline for abstract submittal is **February I**, **2009**. Abstracts are limited to 250 words.

Presented by the Tulsa Geological Society

President's Letter

Dear Members,

Hello,


Here it is; my last official letter as President of the Kansas Geological Society. Wow, what a year. It started out with oil prices climbing and is ending with the prices self adjusting to a 17 month low. I think we are still alright but it sure makes the business interesting as usual.

A couple of things that we (KGS Board) are still working on: one is the upgrade of our digital library. We have explored several options and continue to do so. This is an exciting time to be involved with the digital aspect of all the data we have and will continue to have as LAS log files come into our possession. A second issue we are still looking at is the possibility of having a joint building with the Kansas Geological Survey. We would be separated from the Survey but this is an option we need to look at as they hunt for a place to put a new building that is built to withstand tornados; all the data we have deserves to be in a super safe place.

When I go off the presidency there will still be plenty of work to do with the board and I look forward to still serving the membership in some capacity.

Respectfully submitted,

Ernie Morrison





Update on Walters Digital Library

Many of you have expressed your concern over the time it is taking to complete the new software project for the digital library. We have run into some issues that we hope will be resolved quickly and we want you to know that we are still working on solutions and upgrades.

The KGS Board of Directors and myself are striving for a product that will work the best for you, our members. Please feel free to contact us if you want more information. Our goal is still in sight and we plan to get there!

Rebecca Radford, Manager

Would you like to increase your production?



Well Enhancement Services, LLC is jetting laterals utilizing new technology and coiled tubing. Operating across Kansas, we have perfected the lateral jetting process with the ability to place acid hundreds of feet away from the well bore. This technology is revolutionizing the oil industry across the nation. It has firmly established itself by repeatedly increasing production in both new and existing wells. Contact us for more information, questions or to schedule your next well with WES.



Tap into success.....with WES

Please Contact Us:

Phone: (785) 625-5155 Fax: (785) 625-4151

wesofhays@hotmail.com www.wellenhancement.com

Box 87 Schoenchen, KS 67667

From The Manager

Dear Members,

Another year wraps up and what an interesting year it has been, seeing the highest oil prices ever and then the big slide downward. It's hard to believe how much change can happen in one year.

By the time you read this, we will have a new President of the United States and you all will be thinking about who to vote for on the KGS board. Please look over the candidates information starting on page 14. Every year I say the same thing, thank you to all of those individuals who have agreed to run for office and serve their Society—these people make time for all of the issues that affect all of you in your day-to-day business.

Upcoming dates to remember: The KGS Annual Business Meeting will be held on Tuesday, Dec. 16th, immediately following the tech talk. We have a holiday library schedule posted on page 17. Please plan ahead for your log orders!

I want to take this opportunity to thank my staff here in the library. Your library would not be the same without them! I also want to thank all of the committee chairs for putting on another year of great events for the KGS. The latest being the shooting tournament which had a record number of shooters this year! Please note the thank you to our sponsors on page 11. Those of you who sponsor these events, time after time and event after event—these events would not happen without your support and that support is greatly appreciated.

We have had a very good year in this business and we will hope things start to rebound and we can look forward to several more years of producing more oil & gas in our state.

Happy Holidays to all!

Respectfully submitted, *Rebecca Radford*



Member Profile

Bill Johnson



The geologist profiled in this issue is a man of many talents both within the profession and outside the profession.

He was born on October 30, 1932 in El Dorado and with the exception of time spent in the United States Army and at college has resided there his entire life.

His father worked at the refinery in El Dorado as an electrician and later as a foreman. He has one brother, now retired, who served as an administrator at Virginia Tech.

Commencing his education at Washington Grade School, Bill continued his education in El Dorado culminating in his graduation from El Dorado High School in 1951. Bill then attended Butler County Jr. and later completed his formal education at Kansas State University where he graduated in 1956. He had originally planed to be an engineer and was enrolled in engineering, but a friend who was enrolled in geology persuaded him to take a course in Physical Geology and he changed his major. At K-state Bill, encountered Dr. Henry Beck a professor who he says was really able to relate the subject matter to the students. One of his classmates at K-State was former KGS member, Tom Wesselowski.

Bill spent a brief period working for the Kansas Department of Transportation before being inducted into the United States Army in October of 1956. He attended Ft. Bliss Missile School as a 2nd Lieutenant. He was then sent to a missile unit in Germany and after serving for two years was discharged at Ft. Dix.

After his discharge, Bill returned to KDOT where he remained until 1978. At KDOT, he investigated geological conditions for the engineering design of bridge footings and roadways among other professional activities.

In 1959, he married Norma Beck of Pratt, Kansas who he had met while they were both attending K- State. Norma and Bill have two children: Amanda who lives in California and has four children and Anna, a pharmacist who lives in El Dorado and is in charge of the Pharmacy at Walgreens. Bill joined Star Street Ventures an oil company headquartered in El Dorado. There he worked with Dean Seeber, a KGS member for the next 16 years. He performed the typical duties of a petroleum geologist, subsurface mapping, wellsite supervision etc. Bill believes that Dean exerted some influence on his career as a petroleum geologist. One surprising well on which he was the wellsite geologist during this period was located at Valley Center and it had a very minor show in the Lsg-KC, but the operator decided to set pipe and made a producer out this very small show. A mentor during this period was Wilbur Bradley.

With the oil industry depressed in 1994, Bill departed from Star Street Ventures to become a consultant. He consulted from 1994 until 1996. It was during this period that at Tom Hansen's recommendation, he attended the Hydrology and Environmental Geology School at Oklahoma State University.

In 1996, obtained employment with the Kansas Corporation Commission and remained there until September 5, 2008 when he retired.

Looking back on his extremely wide range of experience as a geologist, there isn't any doubt in Bill's mind that, if he had it to do over, he would still be a geologist. His advice to a young geologist entering the field is "get all the experience you can and stay in the field".

Bill is a member of the AAPG and with the KGS, in the past; he has served on the Licensing Committee and the Nomenclature Committee.

He has been involved in other activities outside of the profession including serving on the Board of Trustees of the Methodist Church, and as a City Commissioner in El Dorado.

Bill has other interests of note: he writes poetry, and he recently authored an article in the "The Crown Block", the Butler County History Center Newsletter concerned with early day rooming houses in El Dorado, inspired by the fact that both his maternal and paternal grandmother's owned and operated these historical houses.

Norma and Bill have traveled extensively in the United States, Europe, Africa, and China and plan to continue the activity.

This profile doesn't really do justice so someone who has been active in practically all phases of geology: engineering, petroleum, environmental, etc. and has had interesting activities outside of the profession.

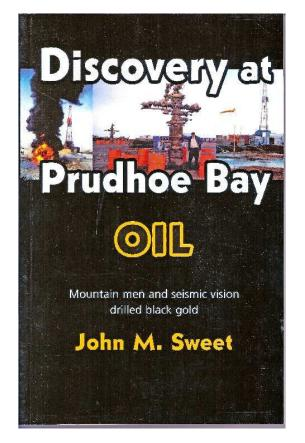
The Kansas Geological Society Wishes to Thank the Following Sponsors for their support of the Clay Shoot

Allied Cementing Co., Inc. Andy's Mud & Chemical **Basic Energy Beredco Drilling The Buckeye Corporation Central Kansas Surveying & Mapping Covey, The Well Watcher Kent Crisler Diamond Testing Dixon Energy**, Inc. **Eagle Creek Corporation Edwards Consulting** Grand Mesa Operating Co. **Gressel Oilfield Service, Inc. H & B Petroleum Corporation** Hesse Petroleum Co., LLC Log Tech, Inc.—Great Lunch!! Log Tech, Inc. of Kansas **Roger L. Martin MBC Well Logging & Leasing McDonald Tank Midwestern Pipeworks** Mud-Co / Service Mud, Inc. Mull Drilling Company **Murfin Drilling Company Nalco Chemical National Oilwell NCRA** Tim Nye **Paragon LLC Pinnacle Seismic, LTD** Pratt Well Service **Raymond Oil Company Jim Rickerts Tim Sanders Don Shawver Sunrise Oilfield Supply Superior Testing Superior Well Service Sweetman Drilling Thoroughbred Associates Tidelands Geophysical Trident Steel Trilobite Testing, LLC**

BOOK REVIEW

by James E. Barkdull

Discovery at Prudhoe Bay—Oil—Mountain Men and Seismic Vision Drilled Black Gold by John M. Sweet (Hancock, 312 pp. \$19.95)



This is the story of early adventurers sleeping under wolf skin blankets, shivering while trekking across ice and tundra in 1900, and whose findings ultimately led their followers along the greatest path of petroleum exploration geology. Atlantic Richfield Company, ARCO, followed this path and found the Prudhoe Bay Oil Field, biggest in North America and probably never to be surpassed on land.

John M. Sweet has written the first history of the Prudhoe Bay oil discovery. This is the inside story that lets you experience the cold, the logistics, and years later, after the decisions are made to drill or not to drill, you are given a pass into the boardrooms – you are a mouse in the wall. If you are an exploration petroleum geologist as I am, you soon realize that this is a 'page-turner'. But for the non-oil folks, John successfully treads the line between the reader off the street and geologists who were not involved – "for the man on the street I tried to give enough Geology 101 for them to understand what oil exploration is all about." Petroleum folks understand what exploration is all about, but we have not tuned in to the general population that only sees us at the gas pump. They will find this book clarifies objectively, the whys and wherefores of the basic and essential talents of oil industry personnel, both stubborn and optimistic at the same time, but totally dedicated to their charge – FIND OIL. Some finds are big like the Prudhoe Bay Field. Some finds are small, but these don't make the news.

John Sweet's book begins with a bang with a forward by Walter J. Hickel, Alaska's second governor. Quote: "This is the story of one of the greatest adventures of the twentieth century." That is putting it mildly. John's beginning simply states the obvious, "The inside story leading to the discovery of the Prudhoe Bay oil field has never been told." Readers will be surprised that there is much to be learned. I have known John for more than fifty-one years since my earliest days as an employee of The Atlantic Refining Company (now morphed to ARCO). I broke out in 1957 in Dallas. In a few months our paths crossed in Billings, Montana, where John was promoted to District Geologist and I transferred to Billings barely knowing which end of a pencil was used to make a contour map. John got me clued in shortly. He has an innate ability to get the most and best out of his associates and that attribute certainly was drawn upon many times in the quest to find oil on the North Slope.

Ask anyone on the street what they can tell you about Alaskan oil. The answers, if any, will be parsed into just a few key words - Prudhoe Bay, ANWR, the Trans-Alaska Pipeline, and the Exxon-Valdez oil spill and that about covers the popular and general knowledge of the subject. Do they know that the U. S. Navy drilled many test wells toward the end of WW II and found some oil, but not in commercial quantities? And, circa 1960, do they know the earliest efforts undertaken to learn about the North Slope geology that eventually lead to the discovery began six decades earlier in 1900? Did they know of the two large oil seepages near Pt. Barrow at the northern tip of Alaska? Doubtlessly, it was centuries ago that the first Eskimos saw those seepages, but it wasn't until the beginning of the twentieth century that the Eskimos told a government school teacher in Barrow, Alaska, about the seeps. They were easy to find because they were flowing from two large mounds over fifty feet high and about 200 feet in diameter. By word-of-mouth this news got back to geologists and prospectors alike. It got to the U.S. Geological Survey folks probably around 1910 who then approved to outfit an expedition to explore northwestern Alaska from the central interior north across the Brooks Mountain Range to Barrow, Alaska. Thus began the long involvement of the USGS in studies that culminated in the Prudhoe Bay oil discovery. But their interest was not to find oil, but to assist in the search for





Security for AAPG Members & Their Families Through Group Insurance

> Life Health Dental Disability Auto and Homeowner Supplemental Plans

AAPG's GeoCare Benefits Insurance Program P. O. Box 189 Santa Barbara, CA 93102-0819 800-337-3140 E-mail: geocarebenefits@agia.com www.geocarebenefits.com



"Setting The New Service Standard"


Burt Gowdy

Technical Sales Engineer

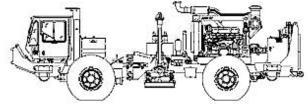
Open Hole Wireline Services Servicing KS, OK, TX & AR

2409 South Purdue Drive Oklahoma City, OK 73128 Fax: (405) 601-5737 Cell: (405) 514-0643 24 hr. Dispatch 1-918-645-1091

Email: Burt.Gowdy@TuckerEnergy.com http://www.TuckerWireline.com







~The TOP CHOICE for 3D SEISMIC~

John H Beury III ~ Pres John Aguilar ~ Op. Mgr.

PHONE (316) 636 - 5552 FAX (316) 636 - 5572

3500 N. Rock Rd., Bldg 800, Suite B Wichita, KS 67226

paragon@paragongeo.com

MEET THE CANDIDATES

Vice President 2009 / President Elect 2010



Rick Saenger

Education:

B.S. Math, North Texas State;B.S. Geology, University of Houston;19 hours graduate studies.

Professional Experience:

Hedke-Saenger Geoscience, Ltd.—presently
Mull Drilling Company
Mustang Oil & Gas;
J.M. Huber Corp.;
Mobil Exploration Co., Inc.;
R. Brewer & Co. Consultant;
Professional Geophysics, Inc.— Seismic Data Processing.

Professional Affiliations:

Kansas Geological Society, AAPG; SEG.

KGS Board and Committees:

Shooting Tournament Committee.



Robert Stolzle

Education:

B.S., Geology, 1972, L.S.U., Baton Rouge, LA

Professional Experience:

Consulting Geologist—1985-Present Foundation Resources Team Resources Corp. Anschutz Corporation Staff Geologist—Kenai Oil & Gas, Inc. 1982-1985 Exploration Geologist—Terra Resources, Inc. 1980-1982 Exploration Geologist—MAPCO, Inc. 1978-1980 Geologist—R.R. Thorup Consulting Geologists 1972-1978

Professional Affiliations:

Kansas Geological Society Licensed Kansas Geologist #278 AAPG Certified Professional Geologist #5692 Society of Petroleum Engineers

KGS Board and Committees:

KGS Board Director 2007-2008

MEET THE CANDIDATES

Secretary / Treasurer 2009—2010



David Clothier

Education:

B.S., Geology, 1980 University of Kansas

Professional Experience:

Geological Manager—McCoy Petroleum Corp. 2007-present Senior Geologist—McCoy Petroleum Corp. 2004-2006 Consulting Geologist—1998-2004 Staff Geologist—McCoy Petroleum, 1993—1998 Consulting Geologist—1983-1993 Staff Geologist—Texas Oil & Gas, Wichita, 1980-1983

Professional Affiliations:

Kansas Geological Society Oklahoma City Geological Society AAPG KIOGA

KGS Board and Committees:

KGS Banquet Chairman



David Withrow

Education:

B.A., Geology,Wichita State University, 1986;M.B.A., Wichita State University, 1989

Professional Experience:

Managing Partner, Edison Energy, L.L.C., since 1995 Vice President of Exploration, Oil Producers, Inc., since 2001 Petroleum Geologist, Hugoton Energy Corp., 1988-1995

Professional Affiliations:

Kansas Geological Society, 1988-Present AAPG #484050, 1984-Present Licensed Kansas Geologist #158

MEET THE CANDIDATES

Board Member At Large 2009-2010



Photo courtesy AJ Photography

Timothy Hellman

Education:

B.A. Geology, 1980 -Wichita State University Post Graduate Classes

Professional Experience:

Lotus Exploration Co. & Lotus Operating Co. 1997—present Raymond Oil Co., Inc. –Exploration Manager, 1980-1997 Staff geologist 1976-1980

Professional Affiliations:

Kansas Geological Society, AAPG, KIOGA,

KGS Board and Committees:

AAPG – Member, 1978 - present
AAPG-Division of Professional Affairs, 1988-present
Kansas Geological Society-Board of Directors: 1991-1992
Kansas Geological Foundation – Charter member
Director- 2006-09, Secretary – 2008-09
Kansas Nomenclature Committee – 1989-1993
KIOGA-Board of Directors 1997 to Present
Petroleum Club of Wichita – Board of Directors, 2004-2009
Petroleum Club Secretary 2004-07, President 2008-2009
AAPG-DPA, Certified Petroleum Geologist #3978



Robert O'Dell

Education:

B.A. Geology, 1979, Wichita State University

Professional Experience:

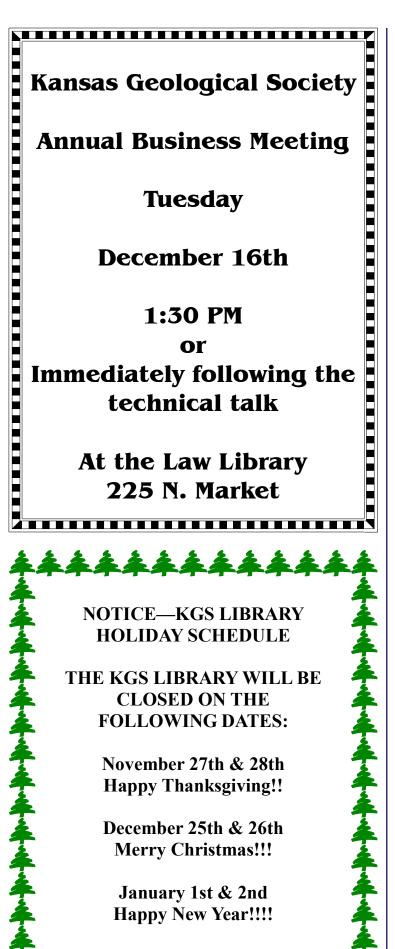
Independent Geologist, 2004—present O'Dell-Tomlinson Exploration, 2000-2004 Kansas Geological Survey, 1998-2000 McCoy Petroleum, 1986-1988 Independent Geologist, 1986-1988 Sid Tomlinson Exploration, 1982-1986 Raymond Oil, Staff geologist, 1977-1982

Professional Affiliations:

Kansas Geological Society, AAPG, KS Licensed Geologist #276

KGS Board and Committees:

KGS Board Member At Large, 1986-1987 VP / President, 1994-1995 Banquet Committee, Cont. Ed. Committee, Distinguished Awards, Future Plans, Library, Picnic committees.



Làààà

ADVERTISER'S DIRECTORY


page

Abercrombie RTD, Inc	18
Allied Cementing Company, Inc	18
Duke Drilling	18
GeoCare Services AAPG	13
Kansas Geological Foundation	23
Lockhart Geophysical	18
LogSleuth	25
Murfin Drilling Company, Inc	18
Olsson Associates	13
PARAGON Geophysical Services, Inc	13
Petrobase	18
Professional Directory	19
Sunrise Oilfield Supply	18
TGS-NOPEC Geophysical Company	2
Trilobite Testing	6
Tucker Wireline Services	13
Walters Digital Library	8
Weatherford	27
Well Enhancement Services, LLC	8

ADVERTISER'S RATES: 2008

Full Page 6 issues 3 issues 1 issue	B&W \$2,000 \$1,080 \$480	Color \$2,500 \$1,325 \$525
1/2 Page6 issues3 issues1 issue	\$1,000 \$540 \$225	\$1,500 \$825 \$350
1/4 Page 6 issues 3 issues 1 issue	\$600 \$325 \$150	\$900 \$525 \$250
 1/8 Page 6 issues 3 issues 1 issue Professional Ad (Bu 6 issues 	\$300 \$175 \$75 siness Card) \$90	\$500 \$325 \$185 \$180

For one-time ads, call Rebecca at 316-265-8676



PROFESSIONAL DIRECTORY

Kirk Rundle

Consulting Geophysicist

3D Seismic Design, Acquisition to Processing QC., Interpretation and Analysis, Subsurface Integration 7340 W. 21st. N., Ste. 100 Wichita, Kansas 67205

Office: 316-721-1421 Fax: 316-721-1843 Home: 316-721-8962 Email:krundle@swbell.net

DON V. RIDER

Consulting Petroleum Geologist Well Site Supervision Geological Studies Completions

8910 W. Central Park Ct. Wichita, KS 67205 Office PH: 316-729-4445 Cell PH: 316-706-7199

Tel.: (972) 712-9036 Fax: (972) 712-0258 Cell: (214) 223-1784

> LANG J. FUQUA Certified Petroleum Geologist

> > 4201 Tanglewood Ln. Frisco, Texas 75035

WESLEY D. HANSEN

Consulting Geologist Well site Supervision Geologic Studies 212 N. Market, Ste 257 Wichita, Kansas 67202 Off: (316) 263-7313 Mobile: (316) 772-6188

KEVIN L. KESSLER

INDEPENDENT/CONSULTING PETROLEUM GEOLOGIST

OIL & GAS PROSPECTS Kansas & Eastern Colorado

 MAILING ADDRESS
 PHONE

 1199 N. PONDEROSA RD.
 RES.: (316) 522-7338

 BELLE PLAINE, KS 67013
 MOBILE: (316) 706-6636

 EMAIL: KKESSLER1199@ADAL.COM

KGJ ENTERPRISES

Contract Oil & Gas Accounting & Office Management

Kathryn G. James, MBA 4278 SW 100th ST. Augusta, KS 67010 (316) 775-0954 (316) 250-5989 kgjames@onemain.com

ROGER L. MARTIN

Independent/Consultant Petroleum Geologist 200 East First Street, Ste. 405 Wichita, Kansas 67202 Office 620-438-2000 Cell: 316-250-6970 Field Cell: 316-655-1227 Email: rogermartingeo@yahoo.com

ALFRED JAMES III

Petroleum Geologist Kansas - Colorado - Alaska

SIPES #1111 Wichita, Kansas 67202 Off: (316) 267-7592

M. Bradford Rine

Honorary Life Member—Kansas Geological Society

Licensed Geologist—KS. #204 Registered Professional Geologist—Wyo. # 189 Certified Geologist—Wyo. # 189 Certified Geologist—XA.P.G. # 2647 S.I.P.E.S. # 1584 S.P.E. #109833-4 PROSPECT EVALUATION • PROSPECT GENERATION WELLSITE SUPERVISION • EXPERT TESTIMONY • OPERATIONS PROPERTY EVALUATION • RESERVOIR STUDIES DRLG./COMP. CONSULTATION Suite 415 DRLG./COMP. CONSULTATION Office: (316) 262-5418 100 S. Main Fax: (316) 264-1328 Wichita, KS 67202 Cell: (316) 772-6829



Paul Gunzelman President/Geologist

Wichita, Kansas 316.634.6026 email p.gun@sbcglobal.net

ROBERT J. GUTRU

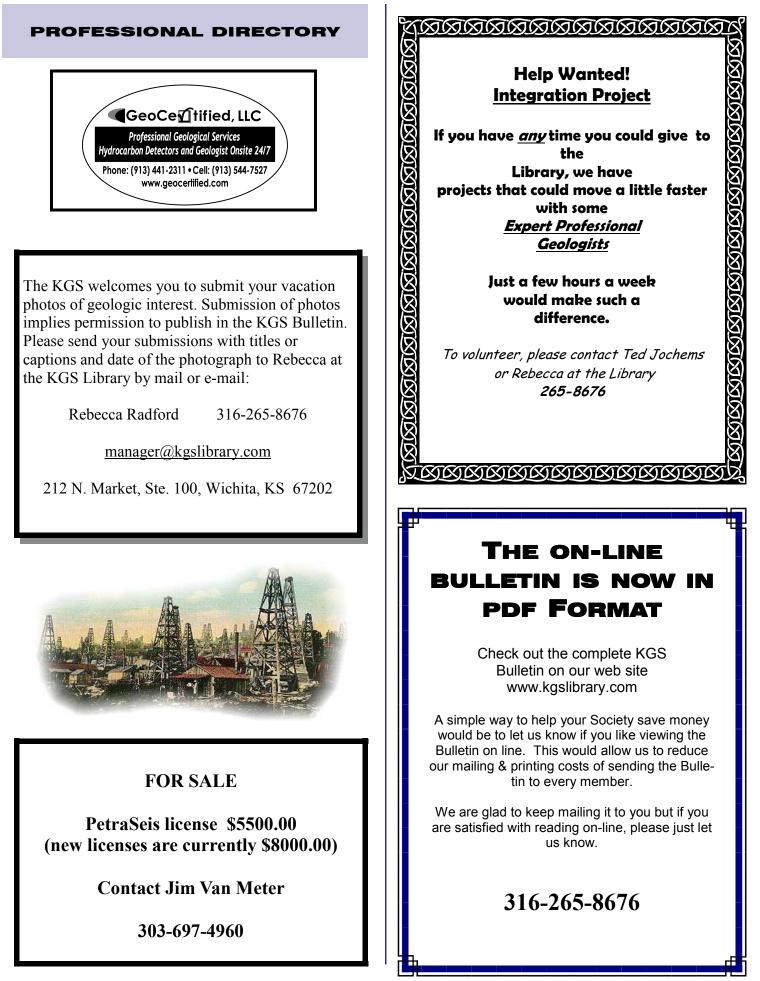
Geologist

300 Farmers & Bankers Bldg. 200 East First Street Wichita, Kansas 67202 Off: (316) 265-3402

MELLAND ENGINEERING Petroleum Engineering & Geological Consulting

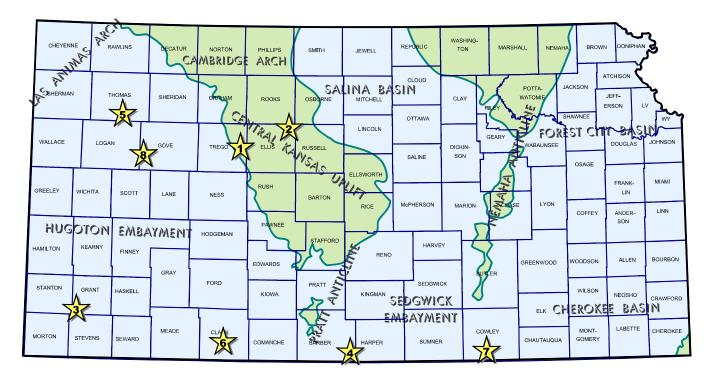
James E. Melland, P.E. Owner Office: (620) 241-4621 Fax: (620) 241-2621 Cell Phone: (661) 319-5950 Email: jemelland@sbcglobal.net Jamesm@mellandengineering.com

P.O. Box 841, McPherson, KS 67460



Exploration Highlights

By John H. Morrison, III Independent Oil & Gas Service



(1) DaMar Resources, Inc., Hays, Kansas, has added lower Cherokee Conglomerate Sand oil production as a new pay source in the Locker North field in Trego County. The firm has completed it's Bongartz-Augustine #2, SW/4 of section 29- T13s-R21W, for 124.5 barrels of oil per day with only a trace of water. The well topped the lower sand zone at 4093 (-1779 KB) and is producing 39 degree gravity crude from perforations shot at four holes per foot from 4094 to 4098 ft. Production is natural. Discovery Drilling tools drilled the well to a total depth of 4179 ft. The well never found the Arbuckle formation. Field area is located about seven and one-quarter miles southeast of Ogallah, Kansas.

(2) Lansing-Kansas City oil deposits have been discovered at the Dinges #15-1 in Ellis county. Operated by IA Operating, the new field wildcat is producing an unknown amount of crude over one mile east of the Lieb East field which has produced oil from the Shawnee, LKC and Arbuckle zones since 1957. Discovery site lies in the NE/4 of section 15- T11s- R16W.

(3) Presco Western LLC is producing oil and gas from the Mississippian Saint Louis formation at the #5-L (18-30-38) Bond in Grant county. The wildcat well was drilled to a total depth of 5988 ft. in the SW/4 of section 18- T30s- R38W, over one and one-half miles east of the Nich (Morrow) oil and gas field in Stanton county.

(4) A new Mississippian oil field has been discovered in Barber County by VAL Energy, Inc. of Wichita, Kansas. New discovery was made at the #1-21 Logan Unit, located in the SW/4 of section 21- T34s- R10W, about one mile southwest of the town of Hazelton. The wildcat well was drilled to a total depth of 4831 ft. in June this year by company Rig #5. The well was placed on the pump on August 11th at an undisclosed rate. Site lies over one mile south of the established Hazelton Townsite field, which was discovered last year by Chieftain Oil Company. The field also produces oil and gas from the Mississippian formation.

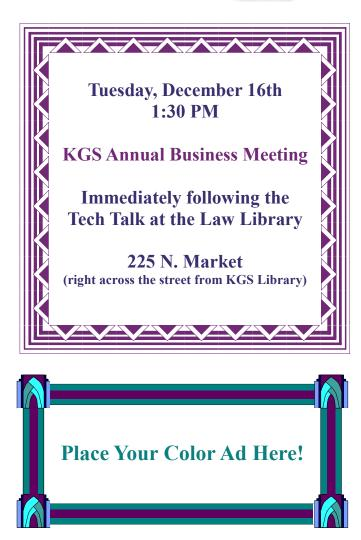
(5) In Thomas County, about three miles northeast of the town of Monument, a new unnamed oil field has been established by Wichita-based McCoy Petroleum Corporation. Operator has completed the 1-35 James A for an undisclosed production volume at site located in the SE/4 of section 35- T10s- R33W. The 4762 foot deep well found oil deposits three-quarters mile northeast of the Cook Northwest field where the Lansing-Kansas City and Cherokee zones have been productive since 1991. The pay source for McCoy's new find has not been reported.

(6) MIDCO Exploration has completed the #1-30 Johnson 'A' as a Mississippian gas well in the SW/4 of section 30- T33s-R23W, in Clark county. The new unnamed field discovery lies one and one-quarter miles north of the multipay Keiger Creek field. Production volume is unknown. The well was drilled to a total depth of 5558 ft.

(7) A new Mississippian oil field has been established one mile west of the Albright field in Cowley county by McGowan Oil Company. New discovery was made at the Christenson #1, NE/4 of section 9-T34s- R5E. The well was put on pump in August at an undisclosed rate. Total depth was 3575 ft.

(8) In Gove county, Lario Oil & Gas Company has completed the Thies Ranch #1-19 for an undisclosed daily potential in the SE/4 of section 19- T14s- R31W. The wildcat well was drilled to a total depth of 4635 ft. at site located two and one-half miles southeast of the recently opened Maurice oil field (Marmaton) in Logan county.







INTERESTED IN BUYING CARD SETS, CABINETS, ETC.??

Larry Friend and Ted Jochems invite you to submit your e-mail address to an automatic notification list when such things come up for sale.

Contact: KGS Library

265-8676



Kansas Geological Foundation

Web Site: www.kgfoundation.org

212 North Market Wichita, Kansas 67202

A not-for-profit educational and scientific corporation

GOALS:

- promote geology and earth science

- preserve geological records
- establish memorials and endowments
- support field trips and seminars
- financial aid and grants to students

PLEASE HELP SUPPORT THE FOUNDATION

Kansas Geological Foundation Services

The Kansas Geological Foundation provides the following services as a part of the organization's commitment to educate the public regarding earth science.

Speaker's Bureau

A list of speakers available to talk about various aspects of geology may be obtained by contacting Janice Bright at the KGS Library, 265-8676. This service is free to the public.

DVD/Videotape Library

The KGF maintains a DVD & videotape library focused primarily on the various fields of earth science. These tapes may be checked out without charge by the public. To obtain a list of tapes, please contact the KGS Library, 212 N. Market, Ste. 100, Wichita, KS 67202, or call Janice Bright at 265-8676. The Kansas Geological Foundation was founded in March, 1989 as a not-for-profit corporation under the guidelines of section 501(c)(3) of the tax code to provide individuals and corporations the opportunity to further the science of geology. It is dedicated to providing charitable, scientific, literary and educational opportunities in the field of geology for the professional geologist as well as the general public.

KGF can receive in-kind donations through which the donor may receive a tax deduction. Of equal importance, the KGF provides the financial resources to sort, process and file this data at the KGS library. If you have a donation to make, please contact the KGF at 265-8676.

Your tax-deductible membership donation helps to defray the cost of processing donations and to support public education programs about the science of geology. Annual membership begins at \$50.00 per year. Donations of \$100.00 or more are encouraged through the following clubs:

Century Club \$500 Club Millennium Club President's Club \$ 100 to \$ 499 \$ 500 to \$ 999 \$1000 to \$5000 \$5000 and over gold and that's another story.

John's has organized his book into 16 chapters, each in itself a comprehensive short story characterizing the steps, taken in historical order of the geological studies of northern Alaska, beginning in 1900 with oil as the ultimate objective, and which headed to the discovery......the ARCO-Humble *Prudhoe Bay State* No. 1 "spudded" on April 22, 1967 at 7:30 in the morning.

Included maps, geological cross sections and photographs provide the reader with visuals of the early surveys and surveyors, explorers, scenery, rivers, mountains, and concomitant color photos that take you into the 60's with planes, mountains, roads, and the exploration folks. The reader will be especially entertained while viewing photo #18 on page 216 – a picture of a large rock to wit: Photo 18. A large example of a large oilstained rock from the Arctic National Wildlife Area (ANWR) – Hmmmmmm! (the Hmmmmmm! is the reviewer's).

Lastly let me skip to a day in the life of well-site geologists Marvin Magnus, ARCO senior geologist William C. Pentilla, and staff geologist Robert Anderson. In oil jargon they were "wellsitters." These guys watch the drilling penetration rate and make a microscopic evaluation of the drill cuttings looking for oil shows 24/7. If they see an increase in the drilling rate they can stop the drilling long enough to circulate the cuttings from that depth to the surface for a more detailed examination under the microscope and with the help of a ultra-violet light. And here is some of the Exploration Geology 101 for non-oil folks. "Oil causes a vellow-to-gold fluorescence when viewed under a fluorescent light. Carbon tetrachloride is a solvent (today lighter fluid - yesterday carbon tetrachloride - parentheses mine) that will free or release the oil from the rock fragments. This will, in turn, cause a streaming cut, which will show up under the fluorescent light. In a glass sample dish, about a couple of inches in diameter, it might look something like a small yellow or gold stream. It is actually the oil released form the rock floating on water. Occasionally, if there is enough oil and the rock releases it easily in the presence of carbon tetrachloride, one may see very small globules of oil. Ordinarily, gas shows are the first good indications of hydrocarbons (oil and gas) because gas is liberated more easily from rocks than oil is."

Drill cuttings are also examined by chromatography. The samples are ground up in a blender and fumes from the blender are sucked through a gas chromatograph. If hydrocarbons are present they are recorded on a chart that displays the various hydrocarbon components. Here is what Bill Pentilla said about the gas shows.

"Our procedure in examining the drilling mud and cuttings was to place a certain measure of drill cuttings and mud in a blender, agitate it for a very short duration, then read [with the chromatograph] the resulting content of the blended mixture. We very soon abandoned this procedure while drilling the Sadlerochit gas and oil reservoir because the resulting gas content was so high the blender would blow its top when the switch was thrown to take a reading. Mud and cuttings would be splattered on us and everything in the mud logging trailer."


John's story goes on with added emphasis projected toward the reader of his profound excitement – that is to contemplate you are an integral part of a major discovery. There cannot be enough superlatives to recreate his work in any but his own words. His early reserve estimate of the discovery well projected oil pay was 2.3 billion barrels of oil. The Prudhoe Bay field ultimately covered about 200 sections (one section is one square mile) with 13 billion barrels of recoverable oil. He said that no one was going to believe this. Subsequent drilling on the Prudhoe Bay structure found many development wells that produced at an initial rate at 24,000 barrels per day, and then some. The Prudhoe Bay fields area today provide 17% of our daily oil demands and all the \$\$\$ stays in the U. S. of A.


And then there's the 800 mile pipeline and off loading facilities at Valdez. WOW! What a trip.

But for the rest of us, there is no more entertaining reading of a true adventure fully documented and realized in this book.....

Respectfully submitted, James E. Barkdull

Note: Mr. Barkdull is a KGS member and petroleum geologist living in Colorado.





U.S.A. LOGS FOR:

ALABAMA ALASKA ARKANSAS ARIZONA CALIFORNIA COLORADO FLORIDA **IDAHO** ILLINOIS INDIANA KANSAS LOUISIANA MICHIGAN MISSOURI MISSISSIPPI MONTANA NEBRASKA NEVADA NEW MEXICO NORTH DAKOTA OKLAHOMA OREGON SOUTH DAKOTA TEXAS UTAH WASHINGTON WEST VIRGINIA WYOMING


CANADIAN LOGS FOR:

ALBERTA BRITISH COLUMBIA SASKATCHEWAN MANITOBA FEDERAL AREAS

Kansas Geological Foundation Memorials

KGS Date Member Deceased		Memorial KGS Established Member		Date Deceased	Memorial Established
	00/00	1000		01/00	2000
Dan Bowles	09/89	1990	Warren E. Tomlinson	01/00	2000
John Brewer	10/89	1990	James A. Morris	01/00	2000
George Bruce	08/89	1990	Eric H. Jager	03/00	2000
Robert Gebhart	01/90	1990	Kenneth W. Johnson	03/00	2000
Ray Anderson, Jr.	11/90 03/91	1990	Dean C. Schaake	03/00	2000
Harold McNeil		1991	Fred S. Lillibridge	05/00	2000
Millard W. Smith	08/91	1991 1991	Jerry A. Langrehr	07/00 07/00	2000
Clinton Engstrand M.F. "Ted" Bear	09/91 10/91	1991	Clark A. Roach Floyd W. "Bud" Mallonee	10/00	2000 2000
James & Kathryn Gould	11/91	1991	Ralph W. Ruuwe	09/00	2000
E. Gail Carpenter	06/91	1991	Robert L. Slamal	02/01	2000
Benton Brooks	09/92	1993	Jerold E. Jesperson	06/01	2001
Robert C. Armstrong	01/93	1992	William A. Sladek	06/01	2001
Nancy Lorenz	02/93	1993	Harlan B. Dixon	06/01	2001
Norman R. Stewart	07/93	1993	Edward B. Donnelly	08/01	2001
Robert W. Watchous	12/93	1993	Richard P. Nixon	02/02	2001
J. George Klein	07/94	1994	Robert W. Frensley	12/01	2002
Harold C.J. Terhune	01/95	1995	Gerald W. Zorger	01/02	2002
Carl Todd	01/95	1995	Don L. Calvin	03/02	2002
Don R. Pate	03/95	1995	Claud Sheats	02/02	2002
R. James Gear	05/95	1995	Merle Britting	2002	2002
Vernon Hess	06/95	1995	Harold Trapp	11/02	2002
E. K. Edmiston	06/95	1995	Donald M. Brown	11/02	2003
Jack Rine	07/95	1995	Elwyn Nagel	03/03	2003
Lee Cornell	08/95	1995	Robert Noll	09/03	2003
John Graves	10/95	1995	Benny Singleton	09/03	2003
Wilson Rains	10/95	1995	Jay Dirks	2003	2003
Heber Beardmore, Jr.	09/96	1996	J. Mark Richardson	02/04	2004
Elmer "Lucky" Opfer	12/96	1996	John "Jack" Barwick	02/01	2004
Raymond M. Goodin	01/97	1997	Richard Roby	03/04	2004
Donald F. Moore	10/92	1997	Ruth Bell Steinberg	2004	2004
Gerald J. Kathol	03/97	1997	Gordon Keen	03/04	2004
James D. Davies	08/88	1997	Lloyd Tarrant	05/04	2004
R. Kenneth Smith	04/97	1997	Robert J. "Rob" Dietterich	08/96	2004
Robert L. Dilts	05/97	1997	Mervyn Mace	12/04	2004
Delmer L. Powers	06/72	1997	Donald Hoy Smith	04/05	2005
Gene Falkowski	11/97	1997	Richard M. Foley	06/05	2005
Arthur (Bill) Jacques	01/98	1998	Wayne Brinegar	06/05	2005
Bus Woods	01/98	1998	Jack Heathman	05/06	2006
Frank M. Brooks	03/98	1998	Charles Kaiser	09/06	2006
Robert F. Walters	04/98	1998	Rod Sweetman	08/06	2006
Stephen Powell	04/98	1998	Karl Becker	10/06	2006
Deane Jirrels	05/98 07/98	1998	Frank Hamlin	10/06 12/06	2006
William G. Iversen		1998	Marvin Douglas		2006
Ann E. Watchous W.R. "Bill" Murfin	08/98 09/98	1998 1998	Robert W. Hammond	04/07 04/07	2007 2007
Donald L. Hellar	09/98 11/98	1998	Eldon Frazey Pete Amstutz	04/07 05/07	2007
Joseph E. Rakaskas	01/99	1998	Charles Spradlin	05/07	2007
Charles W. Steincamp	01/99 02/99	1999	Donald R. "Bob" Douglass	09/07	2007
Robert and Betty Glover	10/96	1999	Vincent Hiebsch	11/07	2007
Howard E. Schwerdtfeger	11/98	1998	Glen C. Thrasher	03/08	2007
W. W. "Brick" Wakefield	03/99	1999	Theodore "Ted" Sandberg	07/08	2008
V. Richard Hoover	01/00	2000	Theodore red Sandberg	01100	2000





All Around You

Weatherford has always been driven by your needs.

Now, with the addition of Precision Energy Services we're continuing to build a world of skills, services and technologies that revolve – and evolve – around you.

The result?

An expanded global network of 25,000 people, 730 service bases and 87 manufacturing facilities in 100 countries.

This increased local knowledge and service is there to support you anywhere, anytime. From midday in the Middle East to midnight in the middle of nowhere.

And with greatly strengthened capabilities in the critical evaluation skills of directional drilling and wireline logging, we can do even more to improve the profitability and productivity of your wells.

To see how our sphere of services can work for you, visit **www.weatherford.com** or contact either your Weatherford or former Precision Energy Services representative.

Drilling | Evaluation | Completion | Production | Intervention

© 2006 Weatherford International Ltd. All rights reserved. Incorporates proprietary and patented Weatherford technology.

CHANGE SERVICE REQUESTED

KGS BULLETIN November—December 2008

November 2008

SUN	MON	TUE	WED	THU	FRI	SAT
						1
2	3	4	5	6	7	8
9	10 Tech Talk	11 KGS Board	12	13	14	15
16	17	18 Tech Talk	19	20	21	22
23	24	25 Tech Talk	26	27 Library Closed-	28 —Thanksgiving	29
30						

December 2008

SUN	MON	TUE	WED	THU	FRI	SAT
	1	2 Tech Talk	3	4	5	6
7	8	9 KGS Board	10	11	12	13
14	15	Tech Talk 16 KGS Annual Bus. Mtg. following	17	18	19	20
21	22	23	24	2526Library Closed—Christmas		27
28	29	30 Tech Talk	31	1 Library Closed	2 Library Closed	Happy New Year!!