

KANSAS GEOLOGICAL SOCIETY

BULLETIN

Volume 83 Number 5

September—October 2008


IN THIS ISSUE

Member Profile:
Mona Manes

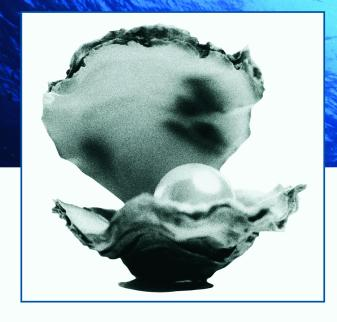
Memorial:
Theodore "Ted" Sandberg

Stromatactis Limestone

Page 14



Introducing



A new way to access U.S. well data from TGS' collection of over 5,000,000 logs

With **OYSTER**, LOG-LINE Plus! users pay a single annual fee for **unlimited downloads** of depth-calibrated smartRASTER® logs from TGS' unrivaled U.S. collection. Having all the data you need is now more affordable than you think.

For more information, please call **888-LOG-LINE** or contact your TGS account manager.









www.tgsnopec.com

NORWAY +47 66 76 99 00 | USA +1 713 860 2100 | UK +44 (0) 1234 272122 | AUSTRALIA +61 8 9480 0000 | RUSSIA +7 495 229 13 24

Table of Contents

	т	
— (1	ш	-

Member l	Profiles:	
Moi	ına Manes	
Memorial	:	
Ted	Sandberg	12
Stromatae	etis Limestone	
Sal 1	Mazzullo	14

Book Review

Departments & Columns:

President's Letter	7
From the Manager	9
Professional Directory	19
Advertiser's Directory	17
KGS Tech Talks	4
Kansas Geological Foundation	23
Exploration Highlights	21
KGF Memorials	26

ON THE COVER:

Outcrop photograph of Altamont Limestone in Labette County, Kansas exposing phylloid algal limestone (upper half of photo) overlying brownish carbonate sand. Pen for scale.

CALL FOR PAPERS

The Kansas Geological Society Bulletin, which is published bimonthly both in hard-copy and electronic format, seeks short papers dealing with any aspect of Kansas geology, including petroleum geology, studies of producing oil or gas fields, and outcrop or conceptual studies. Maximum printed length of papers is 5 pages as they appear in the Bulletin, including text, references, figures and/or tables, and figure/table captions. Inquiries regarding manuscripts should be sent to Technical Editor Dr. Sal Mazzullo at salvatore.mazzullo@wichita.edu, whose mailing address is Department of Geology, Wichita State University, Wichita, Kansas 67260. Specific guidelines for manuscript submission appear in each issue of the Bulletin, which can also be accessed on-line at the Kansas Geological Society web site at http://www.kgslibrary.com

SOCIETY Technical Meetings

FALL 2008

Sept. 16—Scott Sears, IACX

Sept. 23—Macklin Armstrong—"Ethics"

Sept. 30—Dr. Lynn Watney—"High-resolution Squence Straigraphic & Chronostratigraphic Investigations of the Lower Shelf and Basinal Lithofacies of the Upper Devonian and Mississippian in the Southern Mid-Continent"

Oct. 7—Roger Slatt—"A Workflow for Integrated Staigraphic Characterization of Mid-Continent Gas Shales"

Oct. 21—David Chernicky, New Dominion

Oct. 28—TBA

Nov. 18—Dr. Neil Suneson—"Sequence Stratigraphy, Depositional Environment, and Reservoir Character of the Booch Sandstones (Desmoninesian McAlester Formation), Arkoma Basin, Oklahoma"

Nov. 25—TBA

Dec. 2-TBA

Dec. 16- Robert White, Whitestar Energy

Dec. 30-TBA

Location for Technical Meetings

All KGS technical presentations are held at 12:30 p.m. at the Wichita Bar Association, located at 225 N. Market, ground floor conference room, unless otherwise noted.

Note: For those geologists who need 30 points to renew their licenses, there will be a sign-in sheet at each presentation and also a certificate of attendance.

KANSAS GEOLOGICAL SOCIETY



BOARD OF DIRECTORS

PRESIDENT PRESIDENT-ELECT

Ernie Morrison Lynn Watney

SECRETARY TREASURER
Beth Isern Rick Saenger

DIRECTORSADVISORSRobert StolzleChuck BrewerPhil KnightonKent Crisler

COMMITTEE CHAIRMEN

Steve Frankamp

Advertising Kent Scribner
Advisory Chuck Brewer

Kent Crisler

Annual Banquet

Bulletin

Continuing Education

Distinguished Awards

Directory

Environmental
Field Trip

Kent Crisler

Doug Davis

Sal Mazzullo

Robert Cowdery

Philip Knighton

Larry Richardson

Kent Matson

Larry Skelton

Fishing Tournament Future Plans

Golf David Barker
Historian Larry Skelton
Investment Rick Saenger
Library Roger Martin
Ted Jochems

Randy Teter

MembershipLarry FriendNomenclatureJohn H. Morrison, IIIPicnicMarjorie CranePublic RelationsRobert CowderyShooting TournamentLarry RichardsonTechnical ProgramRobert CowderyTicket SalesBill Shepherd

A.A.P.G. DELEGATES

Ernie Morrison Robert Cowdery Alan DeGood 2010 2009 2009

BULLETIN STAFF

EDITOR

Sal Mazzullo

salvatore.mazzullo@wichita.edu (316) 978-7211

ADVERTISING

Kent Scribner

Stelbar Oil Corp. (316) 264-8378

PROFILES/MEMORIALS

Robert D. Cowdery

Consultant (316) 267-9030

EXPLORATION HIGHLIGHTS

John H. Morrison, III

Independent O&G (316) 263-8281

STATE SURVEY

Rex Buchanan

KS Geological Survey (785) 864-3965

SOCIETY NEWS

KGS Library (316) 265-8676

EDITOR EMERITUS

Wes Hansen (316) 863-7313

K.G.S. LIBRARY

PHONE 316-265-8676 FAX 316-265-1013

email: frontdesk@kgslibrary.com or

Web: www.kgslibrary.com

LIBRARY MANAGER

Rebecca Radford 265-8676 manager@kgslibrary.com

The KGS *Bulletin* is published bi-monthly by the Kansas Geological Society, with offices at 212 North Market, Wichita, Kansas 67202 Copyright 2006, The Kansas Geological Society. The purpose of the *Bulletin* is to keep members informed of the activities of the Society and to encourage the exchange and dissemination of technical information related to the Geological profession. Subscription to the *Bulletin* is by membership in the Kansas Geological Society. Limited permission is hereby given by the KGS to photocopy any material appearing in the *KGS BULLETIN* for the non-commercial purpose of scientific or educational advancement. The KGS, a scientific society, neither adopts nor supports positions of advocacy, we provide this and other forums for the presentation of diverse opinions and positions. Opinions presented in these publications do not reflect official positions of the Society.



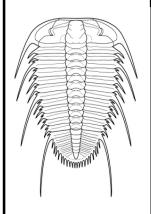
Eleven Trucks Serving Kansas - Colorado - Texas Nebraska - Illinois

Slickline services using the same Alpine Electronic Pressure Guages as used on DST's

Back pressure testing (G1 & G2)

DST's

1-800-728-5369



FAX: 1-785-625-5620 trilobite @eaglecom.net

SHOPS LOCATED IN:

Hays, KS

Scott City, KS

Pratt, KS

Hugoton, KS

Clay City, IL

The KGS regrets that we unintentionally omitted the Hartman Companies
From our thank you in the last edition of the Bulletin

For those who contributed to support the KGS Golf Tournament

Our thanks to the following:

Hartman Oil Co., Inc. H2 Drilling, LLC H2 Trucking, LLC H2 Plains, LLC

CAN YOU NAME THE CRITTER?

Sponsored by Trilobite Testing, Inc.


Is your paleo up to date?

If you know the name of the trilobite, submit your guess via e-mail to manager@kgslibrary.com

Remember that Trilobite Testing is sponsoring your efforts, so be sure to thank Paul Simpson the next time that you see him.

Frank Mize guessed the last two! Come on you guys, give Frank some competition!!

Bulletin committee members and PhD's in Paleontology are prohibited from entering.



President's Letter

Dear Members,

The time between these letters moves swiftly. It is hard to believe that summer is winding down and fall is almost upon us. Almost all geologists are busy with the business and oil has stayed above \$100 a barrel. A bit unbelievable.

As we edge into September remember to mark your calendars for September 16 and the restart of technical talks. Bob Cowdery, as always, has a great slate of speakers to bring before.


The KGS Picnic was well attended and enjoyed by all. It was nice that August had not burned us with its fiery heat but the airconditioned room was still a great place to be in for the picnic. Bingo went well with a couple of bumps with too many winners.

At this time there are no definite plans for a "GEOFEST" this year. If you had an opportunity to attend the Geofest in October 2006 or November 2007 you know what an informative and fun event this can be. The Kansas Geologic Survey is still interested in holding this event as it gives them a chance to show what services they have available and it gives us a chance to learn what all they have to offer. In addition it is a great way to socialize with our colleagues. If you have an interest in this event or have a comment about it please let me know and we can put a Geofest together this year or work on one for next fall.

Everyone that attended the KIOGA luncheon had a treat listening to Dr. Michael Economides and his insight into the business. He spoke well and gave us the good news bad news scenario. Good news is that oil is going to stay high priced for a while with the bad news that it is out of our control. I believe we knew the last part and will enjoy the first part.

Respectfully submitted,

Ernie Morrison





Update on Walters Digital Library

Many of you have expressed your concern over the time it is taking to complete the new software project for the digital library. We have run into some issues that we hope will be resolved quickly and we want you to know that we are still working on solutions and upgrades.

The KGS Board of Directors and myself are striving for a product that will work the best for you, our members. Please feel free to contact us if you want more information. Our goal is still in sight and we plan to get there!

Rebecca Radford, Manager

Would you like to increase your production?



Well Enhancement Services, LLC is jetting laterals utilizing new technology and coiled tubing. Operating across Kansas, we have perfected the lateral jetting process with the ability to place acid hundreds of feet away from the well bore. This technology is revolutionizing the oil industry across the nation. It has firmly established itself by repeatedly increasing production in both new and existing wells. Contact us for more information, questions or to schedule your next well with WES.



Tap into success.....with WES

Please Contact Us:

Phone: (785) 625-5155 Fax: (785) 625-4151

wesofhays@hotmail.com www.wellenhancement.com

Box 87 Schoenchen, KS 67667

From The Manager

Dear Members,

I wanted to take this space to thank our KGS summer help and recognize our entire staff here in the library. We had a great crew this summer and they made great progress on getting incoming data processed. The library staff is processing, on average, 1,000 new logs scanned, printed and filed into the paper library per month. In addition to the logs, we are also processing several hundred plotted geo reports and other miscellaneous data. This is no small task and I want the staff to know how much they are appreciated for their work.



Respectfully submitted, *Rebecca Radford*

The Full Time Crew



Janice Bright Accounting



Rhonda Wisley Front Desk



Tammy Nichols Data Processing

The Part-Time Crew



Kara Parrott



John Goldsmith



Lois Stewart



Mary Kroupa



Alan Heckle

Summer Help



Kelsey Milford



Elizabeth Francis & Lee Huff

Member Profile

Monna Manes



Kansas Geological Society should have an awareness of its female members, who are becoming increasingly more common, as well as its male members. Monna Manes is the first to be profiled for the Bulletin.

Monna's story commences in 1936 in Villisca, Iowa where her father, Chalmer, was farming having previously been a teacher. Her mother, Gladys was a housewife. Monna had two sisters: Mary Lou who works at St. Francis Hospital and Maxown, deceased. Her parents were both killed in the Andover tornado in 1991.

She attended country schools until the eighth grade and from then on until her graduation from high school, she attended schools in Elmo, Missouri. After high school she attended Clarinda Junior College in Clarinda, Iowa where she graduated win an A.A. degree in 1956.

Moving to Wichita after Junior College, Monna found employment with Enmar Incorporated on a n assembly line filling paint cans. In 1957, she went to work for the Fourth National Bank where she stayed for nine years. Although she advanced to a loan teller position, she found the work to be quite boring. Eventually she decided there was more to life and enrolled at Wichita State and selected additional biology classes over banking. In a Physics class she met a girl who suggested that she would enjoy a class in Geology. After taking this introductory class, she was "hooked".

At Wichita State, Monna believes she was fortunate to have Dr. Robert Berg as an instructor and mentor. Monna graduated in Geology in 1970 and received her Masters in 1973. She is of the opinion that Dr. Berg was instrumental in securing Research assistantship and an instructor position for her at Wichita State.

She continued teaching at WSU until 1979 and also taught Geology at Butler County Community College for one semester in 1977.

In 1980, she was hired by R.R.A. Inc as a field geologist to work Eastern Kansas and in 1981, she was employed by Energy Exploration Inc. as Exploration Manager and Head Geologist. Here she met Nelson Thomas who was completing the company's wells. He taught Monna how to sit wells in Western Kansas. Although she did not label Nelson as the biggest character she had encountered, she did describe him as very entertaining.

Monna became an Independent Geologist in 1983 continuing in wellsite work and writing prospectuses for clients. During this period she had some very interesting experiences with some of the "promoters".

With her very gratifying experiences as a Petroleum Geologist, if she had to make the choice of professions again, it would definitely be the same. She has a word of advice to the young geologist entering the field, that being "go to a four year college with a good Department of Geology"

Monna has maintained an interest in Geology and continued her membership in the Kansas Geological Society. Also at one period, she was a member of the American Association of Petroleum Geologists. Currently she has transferred her interest in rocks and minerals to a jewelry and lapidary business and in doing so has put to use the information derived from a course in Mineralogy. She cuts stones, does sliver smithing and designs mountings.

She is not retired, but does find time for camping and traveling and in the past has volunteered her time to help a friend teach a science course at West High.

This has been a far too short description of the background, history and career of one of the KGS's most interesting members.



The Kansas Geological Society Wishes to thank the following supporters of the 2008 Picnic!

Abercrombie Energy, LLC
American Energies Corp.
Basic Energy Services
Don Beauchamp
Big "A" Drilling, LLC
Alan DeGood
Diamond Testing
Eagle Creek Corporation
Edmiston Oil Company, Inc.
Falcon Exploration
Geotechnical Services, Inc.
Grand Mesa Operating Co.
Gressel Oilfield Service, Inc.
Halliburton Energy Services
J. Fred Hambright, Inc.

Gerald D. Honas
Independent Oil & Gas
Phil & Chris Knighton
Knighton Oil Company
Landmark Resources, Inc.
Lario Oil & Gas Company
Lotus Operating Co., L.L.C.
Roger L. Martin
Sal & Chellie Mazzullo
McCoy Petroleum Corporation
McGinness & McGinness

Joseph E. Moreland, Jr.
Ernie & Pat Morrison
Mull Drilling Company, Inc.
Murfin Drilling Company
National Oil
Northern Lights Oil Company
Palomino Petroleum, Inc.
Petroleum Management, Inc.
Phillips Exploration Company
Pickrell Drilling Company, Inc.
Tim G. Pierce
Range Oil Company, Inc.
Raymond Oil Company, Inc.
J. Mark Richardson Family Trust
Brad Rine

Kirk T. Rundle Rick Saenger Ron Schraeder Bill Shepherd Sunrise Oilfield Supply Co. Superior Well Services Val Energy, Inc. Vess Oil Corporation Vincent Oil Corporation Woolsey Petroleum Corporation

Memorial



With the passing of Ted Sandberg on July 13, 2008, the Petroleum Industry lost a leader, the profession lost a stalwart, the Kansas Geological Society lost a Past-President and an Honorary Member, Kansas Geological Foundation lost one of its strongest supporters and many individuals lost a good friend.

Ted was born in Wichita on December 24, 1931 and resided in Wichita most of his life. His father was Advertising Manager of the Wichita Eagle for a period, but later the family followed his father's profession and lived in Miami, Fl; Denver, CO; and Des Moines, Iowa.

Because of the family's travels, Ted was in kindergarten and early elementary school elsewhere, but returned to Wichita and enrolled in Sunnyside Grade School, later he attended Roosevelt Intermediate School. He graduated from Wichita East High School in 1950.

Following graduation, Ted enrolled in the University of Wichita where he came under the guidance of Dr. Ver Wiebe, who helped secure part-time employment with Magnolia Petroleum. Also working for Magnolia at this time was George Mueller.

In 1952, Ted married Sue Ann Hasler and they were together for 55 years. Ted is also survived by sons, Clarke also a geologist in Wichita and Joe of Las Vegas, Nevada. He also is survived by four grandchildren and three great-grandchildren. A sister Diane Sanders of Lawrence, Kansas also is a survivor.

After graduation from the University, Ted was employed by W. L. Hartman as a geological trainee for a short period. In November 1954, Ted was called into

Ted Sandberg

the Air Force as a result of his enrollment in ROTC at the University. From 1954-1956, he was stationed at the Air Force Special Weapons Center, Albuquerque, New Mexico where he served as Research and Development officer responsible for the security of atomic weapons and delivery systems. After spending 13 years in the Inactive Reserve, Ted was discharged with the rank of Captain.

After discharge from the Air Force, Ted returned to Wichita and joined NCRA as a geological trainee and later staff geologist. Ted was employed by NCRA until 1963 when he joined Don Slawson, a local Independent Operator. Ted had a very successful career with Slawson Oil and when he left in 1985, he was Northern Mid-Continent Exploration Manager.

In 1985, Ted established a partnership with Bruce Anderson of Houston, Texas and it operated very successfully for ten years. In 1995, Ted continued operations as Sandberg Oil Co. and continued that operation until his death.

Ted was very active in a number of community organizations, serving as President of the Petroleum Club (1990-1991), WSU Endowment Association and the WSU Geology Advisory Board. He and Sue have been active members of Eastminster Presbyterian Church.

Professionally, besides the presidency of the KGS, he severed as a board member of the Kansas Geological Foundation. He was a member of the American Association of Petroleum Geologists and the Society of Independent Professional Earth Scientists.

Several activities provided great joy to Ted's life. Well into his career, Ted fulfilled a wish to fly, took lesions and owned and piloted his own plane. This accomplishment also supplemented another interest of Ted's that being going to his "second home" at Grove, Oklahoma on the "Grand Lake of the Cherokees" on almost a weekly basis until his health wouldn't permit.

Ted will be greatly missed by all: family, friends, and associates. The family has designated Eastminister Presbyterian Church and the Kansas Geological Foundation as memorial recipients.





Security for AAPG Members & Their Families
Through Group Insurance

Life
Health
Dental
Disability
Auto and Homeowner
Supplemental Plans

AAPG's
GeoCare Benefits Insurance Program
P. O. Box 189
Santa Barbara, CA 93102-0819
800-337-3140
E-mail: geocarebenefits@agia.com
www.geocarebenefits.com



"Setting The New Service Standard"


Burt Gowdy

Technical Sales Engineer

Open Hole Wireline Services Servicing KS, OK, TX & AR

2409 South Purdue Drive Oklahoma City, OK 73128 Fax: (405) 601-5737 Cell: (405) 514-0643 24 hr. Dispatch 1-918-645-1091

Email: Burt.Gowdy@TuckerEnergy.com http://www.TuckerWireline.com





Stromatactis Limestone

There is an excellent guide available at the KGS Library that provides a self-guided tour of buildings in downtown Wichita that were constructed from various types of local and out-of-state stone. Some of those buildings, for example, were constructed of the famous Mississippian Salem Limestone (bioclastic grainstone), and from closer to home, of the pisolitic "Silverdale Limestone" (informal term) of the upper Florence Limestone quarried from southern Cowley County, Kansas. Examples of other types of building stone are present throughout the downtown area. A little-known stone that is present in Wichita as an exterior and interior wall-facing stone, and locally as an interior floor-paving stone, is so-called "stromatactis" limestone (Figure 1). Excellent "exposures" of this rock are present in the Intrust Bank building at the intersection of Main and Douglas Street., and in the lobby of the Commerce Bank building just north and east on Intrust on Main Street.




Figure 1 - Example of stromatactis wall-facing stone from the lobby of the Commerce Bank building on Main Street. Note the red lime mud matrix, and layers with abundant clots of white calcite spar (former marine) cement (arrows). Circle encompasses the cartoon in Figure 2.

Figure 2 - Generalized illustration showing fabric of "clots" in typical stromatactis limestone. The clots are former cavities that were occluded by either fibrous former marine aragonite cement or bladed former high-magnesian calcite marine cement. Cements are interspersed with internal sediments, and cavities may be finally occluded by later non-marine calcite or dolomite cements.

Stromatactis, or "zebra" limestone, has been known for a long time, and was first well-documented geologically by Reuben Ross from outcrops of Ordovician rocks, seemingly of biohermal origin, in Nevada. The conspicuous characteristic of these rocks is the dominantly micritic (lime mud) matrix and the presence of stromatactis – specifically, "clots" of white calcite spar cement throughout the rocks. The origin of such fabrics remained enigmatic for many years until it was finally determined that the "clots" of calcite actually represent syndepositional cavities in the mud that formed during deposition, and which were rapidly occluded by fibrous marine aragonite and/or bladed high-magnesian calcite (now calcite) cement that was precipitated in the voids from marine pore fluids (Figure 2). Such early cementation gave the typically muddy biohermal sediments some degree of coherency. Why such cavities formed originally in the sediments is not known, but ideas vary from them being formed displacively by gas generated by the bacterial decay of organic matter in the sediments, to (less likely) having been formed by the decay of some unknown soft-bodied organisms. In many cases the cements within such cavities are multi-generational in that there are several generations of marine cement present, and many cavities also may include a final porefilling of freshwater or burial calcite or dolomite. The presence of such abundant marine cement in the cavities was facilitated by ample volumes of porosity-occluding marine pore fluids being transported through the sediments, and likely was mediated by bacterial oxidation of organic matter in typically organic-rich muddy sediments. In addition to the marine cements, the cavities also may contain laminae of internal (micritic) sediment washed into the voids from the enclosing sediments. Stromatactis limestones are present throughout the world mainly in Paleozoic and Mesozoic rocks, and they locally are common in Mississippian mud-rich "Waulsortian" limestones that locally are prolific hydrocarbon reservoirs in the southern midcontinent. They probably exist in the subsurface of southernmost Kansas and northern Oklahoma as Mississippian bioherms or "Waulsortian" mounds. Where dolomitized, such bioherms or mounds may be hydrocarbon reservoir objectives.

Chaetetes-Rich Middle Pennsylvanian Limestones



Figure 3 - Roadcut in Labette County of the Altamont Limestone with two highlighted, in-place Chaetetes "heads" (lower part of photo, arrows) and highlighted, overturned head (arrow at top of photo). Enclosing rocks are bioclastic sands. Hammer for scale.

Middle Pennsylvanian (Desmoinesian – Cherokee and Marmaton) limestones are locally prolific hydrocarbon reservoirs in Kansas. In many cases these rocks are described by well-site geologists as being oolitic or very rich in fossils, and with good porosity. Such rocks locally contain very distinctive *Chaetetes*, which are widely regarded as being sponges. *Chaetetes*-rich limestones comprise typical Middle Pennsylvanian reef facies throughout the mid-continent, where they also locally are hydrocarbon reservoirs. Exposures of oil-stained, *Chaetetes*-bearing limestones in the Altamont Limestone in Labette County, Kansas were recently summarily described in a recent KGS Bulletin by Michael Lichtenwalter and Collette Burke (2008). These rocks comprise skeletal (bioclastic) carbonate sands (grainstones) with both in-place and storm-toppled *Chaetetes* "heads" (Figure 3), and they are associated in certain horizons with phylloid algal-rich limestones. Accordingly, they are quite analogous to *Chaetetes*-rich limestones in the subsurface.

Although the rocks in the outcrop example illustrated in Figure 3 are relatively tight, *Chaetetes*-bearing limestones in the subsurface may have tremendous porosity and permeability because of the presence of: (i) interparticle pores in carbonate grainstones; (ii) intraparticle pores in grainstones and in typically micritic phylloid algal-rich limestones; (iii) intraparticle pores within *Chaetetes heads*; and in many cases (iv) vugs in the rocks and *Chaetetes* heads associated with meteoric exposure along and beneath unconformities. *Chaetetes* is very easy to identify in cores, and fragments of *Chaetetes* simiarly are very easy to spot in well cuttings. Hence, trends of potential *Chaetetes* reefs and associated limestone facies can readily be mapped in the subsurface as potential exploration plays.

submitted by Sal Mazzullo

KGS Annual Clay Shoot

When? Oct. 7th

Where? Lynbrooke Sporting Clays Range

See insert in this issue for entry form

The Picnic Committee Wishes to Thank The Following for Donating Bingo Prizes

Aspen Traders
Bedazzled

Bittersweet—Derby

Cocoa Dulce

Marjorie Crane

Curtis Covey

FitzGerald Oil & Gas

Flower Factory

Kansas Geological Society

Lake Afton Public Observatory

Lucinda's

Ernie & Pat Morrison

Old Chicago

Playa Azul

River City Brewery

The First Place

Warren Theaters

Woolsey Operating Company

ADVERTISER'S DIRECTORY

	page
Abercrombie RTD, Inc	18
Allied Cementing Company, Inc	18
Duke Drilling	18
GeoCare Services AAPG	13
Kansas Geological Foundation	23
Lockhart Geophysical	18
LogSleuth	25
Murfin Drilling Company, Inc	18
Olsson Associates	13
PARAGON Geophysical Services, Inc	13
Petrobase	18
Professional Directory	19
Sunrise Oilfield Supply	18
TGS-NOPEC Geophysical Company	2
Trilobite Testing	6
Tucker Wireline Services	13
Walters Digital Library	8
Weatherford	27
Well Enhancement Services, LLC	8

ADVERTISER'S RATES: 2008

Full Page	B&W	Color			
6 issues	\$2,000	\$2,500			
3 issues	\$1,080	\$1,325			
1 issue	\$480	\$525			
1/2 Page					
6 issues	\$1,000	\$1,500			
3 issues	\$540	\$825			
1 issue	\$225	\$350			
1/4 Page					
6 issues	\$600	\$900			
3 issues	\$325	\$525			
1 issue	\$150	\$250			
1/8 Page					
6 issues	\$300	\$500			
3 issues	\$175	\$325			
1 issue	\$75	\$185			
Professional Ad (Business Card)					
6 issues	\$90	\$180			

Note: Full page, 1/2 page and 1/4 page ads receive an ad space in the KGS Directory at no additional charge.

WESTERN KANSAS SOUTHERN NEBRASKA



EASTERN COLORADO OKLAHOMA & TEXAS PANHANDLES

10 Well Service Rigs & **Roustabout Services**

For contract information, please contact: Alan Hays, Well Service Sprvsr.


785-421-2103 or 785-567-8739 (cell)

East Highway 24—Hill City, KS 67642

10 Drilling Rigs

For contract information, please contact: **Blaine Miller / Drilling Department** 316-858-8607 (Direct) or 316-267-3241

250 N. Water #300—Wichita, KS 67202





Operating 4 Rigs in Western Kansas & NW Oklahoma

150 N. MAIN SUITE 801 WICHITA, KANSAS 67202-1383

(316) 262-1841



Great Bend (620) 793-5861

Ness City (785) 798-3843 **Medicine Lodge** (620) 886-5926



Acidizing Available at Medicine Lodge District

Russell (785) 483-2627

Oakley (785) 672-3452

Lockhart Geophysical Company

Call (303) 592-5220 FAX (303) 592-5225 Or E-mail lockden@xpert.net

> 2D & 3D Seismic Acquisition Vibroseis Specialists



SALES OFFICES

Wichita, KS

800-777-7672

Great Bend, KS

316-792-3130

/lob: 316-786-4255

JAPEX GDAPS-4 Distributed System

We'll give you seismic excellence

PETROBASE

The Digital Database for Western Kansas

High Quality Data Your Software Can Use Includes All Central and Western Counties All Wells — Dating from the 1800's

The Most Complete and Extensively Edited Data Available Headers • Tops • Dsts • Perfs and Other Unique Features Geologically Selected Formation Tops-Consistent Stratigraphic Nomenclature Accurate Latitudes-Longitudes Tied to Digital Land Grids

Robert D. Dougherty, Geologist P.O. Box 1065

18

Phone (620)793-9055 Great Bend, Kansas 67530

or call WhiteStar Corporation in Denver - (303) 781-5182



FULL LINE SUPPLY STORE

STORES

Ness City, KS 800-589-5733

El Dorado, KS 316-321-9323

With Pump Shop Offering New & Used Garden City, KS Pipe, Equip. & Fittings 877-976-1700

Spivey, KS 316-532-5261

New Office Hugoton, KS 620-428-6604

Employee Owned

McCook, NE 308-345-1542

PROFESSIONAL DIRECTORY

Kirk Rundle **Consulting Geophysicist**

3D Seismic Design, Acquisition to Processing QC., Interpretation and Analysis, Subsurface Integration 7340 W. 21st. N., Ste. 100 Wichita, Kansas 67205

Office: 316-721-1421 Fax: 316-721-1843 Home: 316-721-8962 Email:krundle@swbell.net

DON V. RIDER

Consulting Petroleum Geologist Well Site Supervision **Geological Studies** Completions

8910 W. Central Park Ct. Wichita, KS 67205

Office PH: 316-729-4445 Cell PH: 316-706-7199

Tel.: (972) 712-9036 Fax: (972) 712-0258 Cell: (214) 223-1784

> LANG J. FUQUA **Certified Petroleum Geologist**

> > 4201 Tanglewood Ln. Frisco, Texas 75035

WESLEY D. HANSEN

Consulting Geologist

Well site Supervision Geologic Studies 212 N. Market, Ste 257 Wichita, Kansas 67202 Off: (316) 263-7313 Mobile: (316) 772-6188

KEVIN L. KESSLER INDEPENDENT/CONSULTING PETROLEUM GEOLOGIST WELLSITE SUPERVISION • GEOLOGIC RESEARCH

KANSAS & EASTERN COLORADO MAILING ADDRESS

RES.: (316) 522-7338 1199 N. PONDEROSA RD. BELLE PLAINE, KS 67013 MOBILE: (316) 706-6636 EMAIL: KKESSLER1199@AOL.COM

KGJ ENTERPRISES

OIL & GAS PROSPECTS

Contract Oil & Gas Accounting & Office Management

Kathryn G. James, MBA 4278 SW 100th ST. Augusta, KS 67010

(316) 775-0954 (316) 250-5989 kgjames@onemain.com

ROGER L. MARTIN

Independent/Consultant Petroleum Geologist 200 East First Street, Ste. 405 Wichita, Kansas 67202

Office 620-438-2000 Cell: 316-250-6970

> Field Cell: 316-655-1227 Email: rogermartingeo@yahoo.com

ALFRED JAMES III

Petroleum Geologist Kansas - Colorado - Alaska

SIPES #1111 Wichita, Kansas 67202 Off: (316) 267-7592

M. Bradford Rine

Honorary Life Member—Kansas Geological Society

Licensed Geologist—KS. #204 Registered Professional Geologist—Wyo. # 189 Certified Geologist—A.A.P.G. # 2647 S.I.P.E.S. # 1584 S.P.E. #109833-4

PROSPECT EVALUATION • PROSPECT GENERATION
WELLSITE SUPERVISION • EXPERT TESTIMONY • OPERATIONS
PROPERTY EVALUATION • RESERVOIR STUDIES DRLG,/COMP. CONSULTATION Office: (316) 262-5418
Fax: (316) 264-1328
Cell: (316) 772-6829

Suite 415 100 S. Main Wichita, KS 67202



Paul Gunzelman President/Geologist

Wichita, Kansas 316.634.6026 email p.gun@sbcglobal.net

ROBERT J. GUTRU

Geologist

300 Farmers & Bankers Bldg. 200 East First Street Wichita, Kansas 67202 Off: (316) 265-3402

MELLAND ENGINEERING

Petroleum Engineering & Geological Consulting

James E. Melland, P.E.

Owner Office: (620) 241-4621 Fax: (620) 241-2621 Cell Phone: (661) 319-5950 Email: jemelland@sbcglobal.net Jamesm@mellandengineering.com

P.O. Box 841, McPherson, KS 67460

PROFESSIONAL DIRECTORY




The KGS welcomes you to submit your vacation photos of geologic interest. Submission of photos implies permission to publish in the KGS Bulletin. Please send your submissions with titles or captions and date of the photograph to Rebecca at the KGS Library by mail or e-mail:

Rebecca Radford 316-265-8676

manager@kgslibrary.com

212 N. Market, Ste. 100, Wichita, KS 67202



Help Wanted! Integration Project

If you have any time you could give to

the
Library, we have
projects that could move a little faster
with some
<u>Expert Professional</u>
Geologists

Just a few hours a week would make such a difference.

To volunteer, please contact Ted Jochems or Rebecca at the Library
265-8676

THE ON-LINE BULLETIN IS NOW IN PDF FORMAT

Check out the complete KGS Bulletin on our web site www.kgslibrary.com

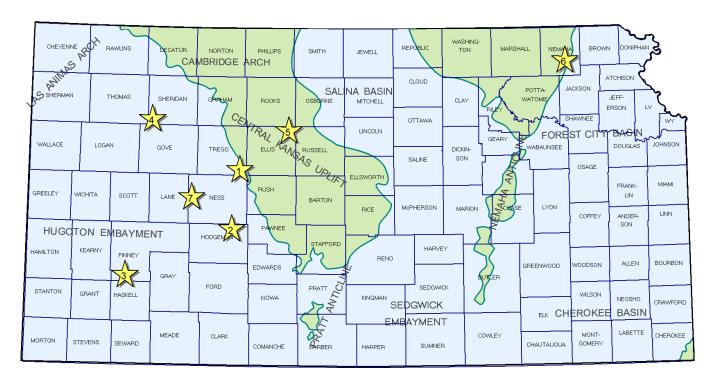
A simple way to help your Society save money would be to let us know if you like viewing the Bulletin on line. This would allow us to reduce our mailing & printing costs of sending the Bulletin to every member.

We are glad to keep mailing it to you but if you are satisfied with reading on-line, please just let us know.

316-265-8676

Exploration Highlights

By John H. Morrison, III Independent Oil & Gas Service



- (1) Pintail Petroleum LTD has recovered crude oil from the Cherokee Sands at the Double F Ranch #1-30 exploratory well in Trego county. The wildcat well found oil deposits between the Kutina field to the northeast and the Kutina Southwest field to the southwest. Both fields have produced Cherokee oil in the past, but closest recognized infield production lies over one-half mile away. Pintail's latest find is spotted in the SE/4 of section 30- T15s- R21W, about five and one half miles northeast of Brownell, Kansas. No other production details have been reported. Total depth is 4309 ft
- (2) In Hodgeman county, about five miles northeast of the city of Hanston, Rains & Williamson Oil Company has discovered Mississippian oil deposits at the Hahn #1, located in the SE/4 of section 25- T21s- R22W. The new unnamed pool opener was placed on production in early July '08 at an undisclosed rate. Anderson Drilling tools were used to drill the well to total depth of 4489 ft. The well site lies nearly two and one-half miles southwest of the Marena field that produced oil from the Mississippian from 1973 to 1981.
- (3) One mile north of the Kisner (Morrow oil) field in Finney county, BEREXCO, Inc. is producing an unknown amount of oil from both the Atoka and Morrow formations at their Craft Trust #1-25. The wildcat well was drilled by


- company rig to a total depth of 5373 ft. in the SE/4 of section 25-T26s- R33W. No other details are available. The new unnamed field is located 13 miles south of Garden City, Kansas.
- (4) Russell Oil has discovered a new producing horizon within the Zelda field in Sheridan county. New Marmaton oil pay has been established with the completion of the #1 FL Unit in the SW/4 of section 19- T10s- R30W. The well adds to the existing Lansing-Kansas City oil output coming from two earlier wells completed by Russell Oil that established the Zelda field last year. Russell Oil hired H2 Drilling to drill the well to a total depth of around 4550 ft. No details have been released. Field area lies four miles northwest of Grinnell, Kansas.
- (5) IA Operating has completed their #10-1 Roger well to establish a new unnamed oil field in Ellis county. The new reserves were discovered in the SE/4 of section 10- T11s-R16W, about seven miles southeast of Codell, Kansas, and over one and one-half miles east of the multiple pay Lieb Northeast field. Though no details have been released, the general area produces oil and gas from the Shawnee, Lansing-Kansas City and Marmaton groups. However, Reagan Sand zone was designated as the primary zone of interest with closest Pennsylvanian Basal production located over two miles away from the lease.

21

- (6) In the northeast Kansas county of Nemaha, Wichitabased Noble Petroleum has discovered oil deposits at the Rilinger #1 wildcat venture that was drilled in the SW/4 of section 25- T4s- R13E. C & G Drilling tools were used to drill to an estimated 3800 ft. The Viola, Simpson and Hunton zones were originally targeted for exploration. Well site is situated one and one-half miles southwest of the McClain Southwest pool where the Viola and Simpson zones are productive. No production information has been released. The new unnamed field lies just northeast and outside of the Goff city limits.
- (7) Larson Engineering has completed it's #1-30 Vogel as Mississippian oil producer in the SE/4 of section 30- T18s-R26W, in Ness county. The wildcat well opens a new unnamed field three-quarters mile south of the Lamoree North field which Larson discovered in 2005. The Lamoree field has produced over 196,000 barrels of crude oil from the Mississippian formation since its founding. Larson has successfully completed seven out of eight wells as producers in the field to date. The Vogel lease is located about three and three-quarters miles southeast of the town of Alamota, Kansas.








INTERESTED IN BUYING CARD SETS, CABINETS, ETC.??

Larry Friend and Ted Jochems invite you to submit your e-mail address to an automatic notification list when such things come up for sale.

Contact: KGS Library

265-8676



Kansas Geological Foundation

Web Site: www.kgfoundation.org

212 North Market Wichita, Kansas 67202

A not-for-profit educational and scientific corporation

GOALS:

- promote geology and earth science
- preserve geological records
- establish memorials and endowments
- support field trips and seminars
- financial aid and grants to students

PLEASE HELP SUPPORT THE FOUNDATION

Kansas Geological Foundation Services

The Kansas Geological Foundation provides the following services as a part of the organization's commitment to educate the public regarding earth science.

Speaker's Bureau

A list of speakers available to talk about various aspects of geology may be obtained by contacting Janice Bright at the KGS Library, 265-8676. This service is free to the public.

DVD/Videotape Library

The KGF maintains a DVD & videotape library focused primarily on the various fields of earth science. These tapes may be checked out without charge by the public. To obtain a list of tapes, please contact the KGS Library, 212 N. Market, Ste. 100, Wichita, KS 67202, or call Janice Bright at 265-8676.

The Kansas Geological Foundation was founded in March, 1989 as a not-for-profit corporation under the guidelines of section 501(c)(3) of the tax code to provide individuals and corporations the opportunity to further the science of geology. It is dedicated to providing charitable, scientific, literary and educational opportunities in the field of geology for the professional geologist as well as the general public.

KGF can receive in-kind donations through which the donor may receive a tax deduction. Of equal importance, the KGF provides the financial resources to sort, process and file this data at the KGS library. If you have a donation to make, please contact the KGF at 265-8676.

Your tax-deductible membership donation helps to defray the cost of processing donations and to support public education programs about the science of geology. Annual membership begins at \$50.00 per year. Donations of \$100.00 or more are encouraged through the following clubs:

 Century Club
 \$ 100 to \$ 499

 \$500 Club
 \$ 500 to \$ 999

 Millennium Club
 \$1000 to \$5000

 President's Club
 \$5000 and over

KGS PICNIC PHOTOS

The KGS Picnic was another successful event thanks to Marjorie Crane, picnic chair, Pat Morrison & Paul Ramondetta. We had a great turnout and wonderful weather. There seems to be many more little ones attending again and that is good to see. The number of little ones must be in direct correlation with the number of young people involved in the oil and gas industry in our state. The KGS and the picnic committee wish to thank all of the supporters of this event and those businesses that contributed prizes for bingo. We would also like to thank the WSU students who worked the check-in table.









U.S.A. LOGS FOR:

ALABAMA **ALASKA** ARKANSAS ARIZONA CALIFORNIA COLORADO FLORIDA IDAHO ILLINOIS INDIANA KANSAS LOUISIANA MICHIGAN MISSOURI MISSISSIPPI MONTANA **NEBRASKA** NEVADA **NEW MEXICO** NORTH DAKOTA **OKLAHOMA** OREGON **SOUTH DAKOTA** TEXA5 UTAH WASHINGTON WEST VIRGINIA WYOMING


CANADIAN LOGS FOR:

ALBERTA BRITISH COLUMBIA SASKATCHEWAN MANITOBA FEDERAL AREAS

Kansas Geological Foundation Memorials

KGS Member	Date Deceased	Memorial Established	KGS Member	Date Deceased	Memorial Established
	0.0 (0.0	1000		0.1.40.0	• • • • •
Dan Bowles	09/89	1990	Warren E. Tomlinson	01/00	2000
John Brewer	10/89	1990	James A. Morris	01/00	2000
George Bruce	08/89	1990	Eric H. Jager	03/00	2000
Robert Gebhart	01/90	1990	Kenneth W. Johnson	03/00	2000
Ray Anderson, Jr.	11/90	1990	Dean C. Schaake	03/00	2000
Harold McNeil	03/91	1991	Fred S. Lillibridge	05/00	2000
Millard W. Smith	08/91	1991	Jerry A. Langrehr	07/00	2000
Clinton Engstrand	09/91	1991	Clark A. Roach	07/00	2000
M.F. "Ted" Bear	10/91	1991	Floyd W. "Bud" Mallonee	10/00	2000
James & Kathryn Gould	11/91	1991	Ralph W. Ruuwe	09/00	2000
E. Gail Carpenter	06/91	1993	Robert L. Slamal	02/01	2001
Benton Brooks	09/92	1992	Jerold E. Jesperson	06/01	2001
Robert C. Armstrong	01/93	1993	William A. Sladek	06/01	2001
Nancy Lorenz	02/93	1993	Harlan B. Dixon	06/01	2001
Norman R. Stewart	07/93	1993	Edward B. Donnelly	08/01	2001
Robert W. Watchous	12/93	1993	Richard P. Nixon	02/02	2002
J. George Klein	07/94	1994	Robert W. Frensley	12/01	2002
Harold C.J. Terhune	01/95	1995	Gerald W. Zorger	01/02	2002
Carl Todd	01/95 03/95	1995 1995	Don L. Calvin	03/02 02/02	2002 2002
Don R. Pate			Claud Sheats		
R. James Gear	05/95	1995	Merle Britting	2002	2002
Vernon Hess	06/95 06/95	1995 1995	Harold Trapp	11/02	2002
E. K. Edmiston	06/95	1995	Donald M. Brown	11/02 03/03	2003 2003
Jack Rine	07/95 08/95	1995	Elwyn Nagel Robert Noll	03/03	2003
Lee Cornell John Graves	10/95	1995		09/03	2003
Wilson Rains	10/95	1995	Benny Singleton Jay Dirks	2003	2003
Heber Beardmore, Jr.	09/96	1995	J. Mark Richardson	02/04	2003
Elmer "Lucky" Opfer	12/96	1996	John "Jack" Barwick	02/04	2004
Raymond M. Goodin	01/97	1990	Richard Roby	03/04	2004
Donald F. Moore	10/92	1997	Ruth Bell Steinberg	2004	2004
Gerald J. Kathol	03/97	1997	Gordon Keen	03/04	2004
James D. Davies	08/88	1997	Lloyd Tarrant	05/04	2004
R. Kenneth Smith	04/97	1997	Robert J. "Rob" Dietterich	08/96	2004
Robert L. Dilts	05/97	1997	Mervyn Mace	12/04	2004
Delmer L. Powers	06/72	1997	Donald Hoy Smith	04/05	2005
Gene Falkowski	11/97	1997	Richard M. Foley	06/05	2005
Arthur (Bill) Jacques	01/98	1998	Wayne Brinegar	06/05	2005
Bus Woods	01/98	1998	Jack Heathman	05/06	2006
Frank M. Brooks	03/98	1998	Charles Kaiser	09/06	2006
Robert F. Walters	04/98	1998	Rod Sweetman	08/06	2006
Stephen Powell	04/98	1998	Karl Becker	10/06	2006
Deane Jirrels	05/98	1998	Frank Hamlin	10/06	2006
William G. Iversen	07/98	1998	Marvin Douglas	12/06	2006
Ann E. Watchous	08/98	1998	Robert W. Hammond	04/07	2007
W.R. "Bill" Murfin	09/98	1998	Eldon Frazey	04/07	2007
Donald L. Hellar	11/98	1998	Pete Amstutz	05/07	2007
Joseph E. Rakaskas	01/99	1999	Charles Spradlin	05/07	2007
Charles W. Steincamp	02/99	1999	Donald R. "Bob" Douglass	09/07	2007
Robert and Betty Glover	10/96	1998	Vincent Hiebsch	11/07	2007
Howard E. Schwerdtfeger	11/98	1999	Glen C. Thrasher	03/08	2008
W. W. "Brick" Wakefield	03/99	1999	Theodore "Ted" Sandberg	07/08	2008
V. Richard Hoover	01/00	2000			





All Around You

Weatherford has always been driven by your needs.

Now, with the addition of Precision Energy Services we're continuing to build a world of skills, services and technologies that revolve – and evolve – around you.

The result?

An expanded global network of 25,000 people, 730 service bases and 87 manufacturing facilities in 100 countries.

This increased local knowledge and service is there to support you anywhere, anytime. From midday in the Middle East to midnight in the middle of nowhere.

And with greatly strengthened capabilities in the critical evaluation skills of directional drilling and wireline logging, we can do even more to improve the profitability and productivity of your wells.

To see how our sphere of services can work for you, visit **www.weatherford.com** or contact either your Weatherford or former Precision Energy Services representative.

Drilling | Evaluation | Completion | Production | Intervention

© 2006 Weatherford International Ltd. All rights reserved. Incorporates proprietary and patented Weatherford technology:

PRSRT STD US POSTAGE PAID WICHITA KS PERMIT NO 923

KGS BULLETIN September—October 2008

September 2008

SUN	MON	TUE	WED	THU	FRI	SAT
	1 Library closed Labor Day	2	3	4	5	6
7	8	9 KGS Board	10	11	12	13
14	15	16 Tech Talk	17	18	19 Energy Librar	y Conference
21	22	23 Tech Talk	24	25	26	27
28	29	30 Tech Talk				

October 2008

SUN	MON	TUE	WED	THU	FRI	SAT
			1	2	3	4
5	6	Tech Talk 7 KGS Clay Shoot	8	9	10	11
12	13	14 KGS Board	15	16	17	18
19	20	21 Tech Talk	22	23	24	25
26	27	28 Tech Talk	29	30	31	

www.kgslibrary.com